

### D. 3.1.3

# Danube Floodplain inventory for active and potentially restorable floodplains

Activity: 3.1

**Activity-Leader:** 

SZTE – University of Szeged, Hungary

Project co-funded by the European Union (ERDF, IPA funds)



#### Table of Contents

1.	Introduction
2.	Deliverable 3.1.3. Danube Floodplain inventory for active and potentially restorable floodplains4

Annex 1. Danube Floodplain inventories
--



#### 1. Introduction

Among all natural disasters, floods have the greatest damage potential worldwide (UNISDR 2015). In recent years, awareness was raised, leading to the development of new approaches in integrated flood risk management as demanded by the EU Floods Directive (2007/60/EC) by integrating non-structural and structural measures for flood protection. Such new methods of flood mitigation should especially focus on preserving and/or restoring floodplains (Habersack, Schober & Hauer 2015). Therefore, WP3 of the Danube Floodplain project has the purpose to review and update active and former floodplain areas including data collection and analyses of these data using GIS. The aim is to provide a spatial reference framework with accompanied database based on comprehensive inventory of floodplain areas and their multicriteria analysis along the Danube River and selected tributaries. The resulting actual and potential floodplain areas inventory will provide the main spatial reference base (geodatabase), where other hydrological, hydraulic, ecological and socio-economic parameters will be analysed (Activity 3.1).

In the first step for this approach, active and potential floodplains were identified. The floodplains will be displayed in the Danube GIS and the Danube Floodplain GIS (DFGIS). Active floodplains were originally defined as all areas which are still flooded during an HQ<sub>100</sub> but have been extensively edited and potential floodplains are areas which are currently not flooded, but have the theoretical potential to be reconnected to the river system again. The definition of the active and potential floodplains was a joint effort of all partners in the framework of Activity 3.2.

In the next step, both floodplain types were evaluated with the Floodplain Evaluation Matrix (FEM), which is a holistic, integrative tool for the assessment of hydrological, hydraulic, ecological and socio-economic effects of a floodplain (Activity 3.2).

In the last step, based on the FEM parameters, all active and potential floodplains along the Danube and selected tributaries were ranked to identify priority areas for preservation and/or restoration ("restoration demand"). The results of the ranking are stored in a spatial database, the DFGIS and are published on a public web map and in the Danube GIS. A summary of the ratings and restoration demand is published as the Danube Floodplain inventory (DFInv) (Activity 3.1).

Activity 3.1 is responsible for the following deliverables:

- D 3.1.1. List of jointly accepted data sources and criteria to build up DFGIS and DFInv
- D 3.1.2. Geodatabase and Danube Floodplain GIS for active and potentially restorable floodplains
- D 3.1.3. Danube Floodplain inventory for active and potentially restorable floodplains



## 2. Deliverable 3.1.3. Danube Floodplain inventory for active and potentially restorable floodplains

An overview of the results of the active and potential floodplain modelling is published as the Danube Floodplain inventory. The Inventory gives a textual overview of the FEM ratings and Restoration demand as specified D.3.1.3. The data are automatically read from the geodatabase (D.3.1.2) and converted to the layout of the inventory. The parameters that are published in the DFInv are listed in Table 1.


Name of field	data type/length	Full name of the parameter	Unit
DFGIS_ID	text/50	ID of the floodplains	
FP_Type	text/50	Floodplain type	Yes/no
Location	text/50	Location of the Floodplain	
Transbound	text/10	Does the Floodplain cross country boundary	
HQ100	numeric, integer	HQ100	m³/s
Km_from	numeric, double	Starting river kilometer	km
Km_to	numeric, double	End river kilometer	km
PDF	text/254	Link to the DFInv PDF file	
SHP	text/254	Link to the zip file with the shape files	
Area	numeric, double	Area (ha)	ha
FPlength	numeric, double	Length of the floodplain	km
Chan_width	numeric, integer	Width of the channel	m
R_delta_Q	numeric, integer	FEM Rating of peak reduction $\Delta Q$	1, 3 or 5
R_delta_t	numeric, integer	FEM Rating of flood wave translation $\Delta t$	1, 3 or 5
R_delta_h	numeric, integer	FEM Rating of water level change $\Delta h$	1, 3 or 5
R_C_fp_wb	numeric, integer	FEM Rating of Connectivity	1, 3 or 5
R_Prot_spp	numeric, integer	FEM Rating of Existence of protected species	1, 3 or 5
R_Building	numeric, integer	FEM Rating of potentially affected buildings	1, 3 or 5
R_Land_use	numeric, integer	FEM of Rating of Land use	1, 3 or 5
R_Hyd_eff	numeric, integer	FEM Rating of effects in case of extreme discharge	1, 3 or 5
R_delta_v	numeric, integer	FEM Rating of flow velocity $\Delta v$	1, 3 or 5
R_prot_hab	numeric, integer	FEM Rating of Existence of protected habitats	1, 3 or 5
R_veg_nat	numeric, integer	FEM Rating of Vegetation naturalness	1, 3 or 5
R_WL_dyn	numeric, integer	FEM Rating of water level dynamics	1, 3 or 5

Table 1: Selection of parameters published in the DFInv



R_pl_int	numeric, integer	FEM Rating of Presence of documented planning interests	1, 3 or 5
R_delt_Tau	numeric, integer	FEM Rating of bottom shear stress $\Delta \tau$	1, 3 or 5
R_p_tp_hab	numeric, integer	FEM Rating of potential for typical habitats	1, 3 or 5
R_wb_stat	numeric, integer	FEM Rating of ecological water body status	1, 3 or 5
Restoratio	text/25	Restoration demand	lower, medium, higher

The DFInv gives the FEM ratings per category. The colours indicate the performance on the parameters. A map with the outline of the active floodplain is provided in the colour of the Restoration demand, and an overview map is given showing the location of the floodplain in relation to the Danube region (Figure 1).

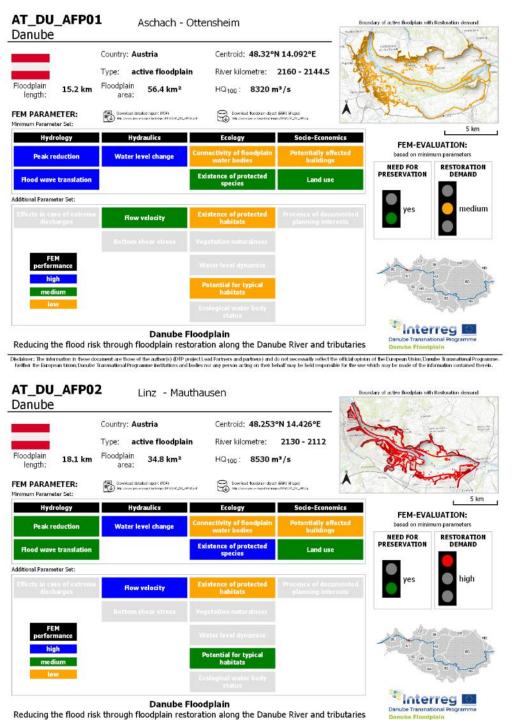


claimer: The information in these document are those of the author(s) (DTP project Lead Partners and partners) and do not necessarily reflect the official comion of the European Union/Danube Transnational Programme institutions and bodies nor any person acting on their behalf may be held responsible for the use which may be made of the information contained therein.

Figure 1. Danube Floodplain inventory

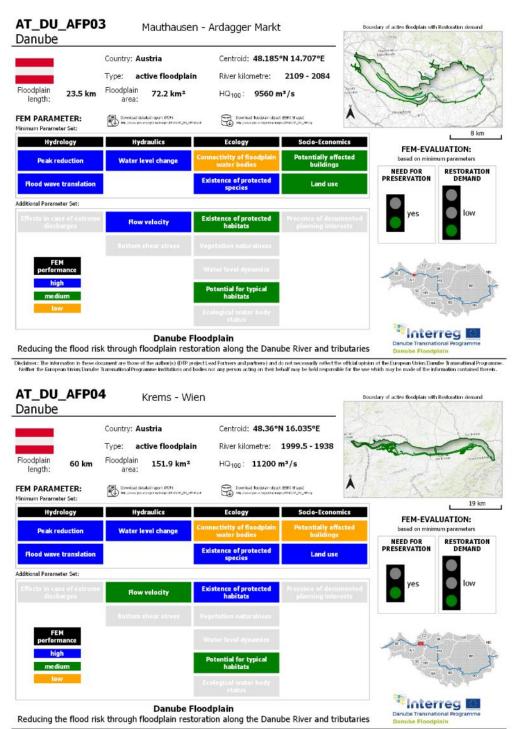


#### Annex 1. Danube Floodplain inventories active and potential floodplains

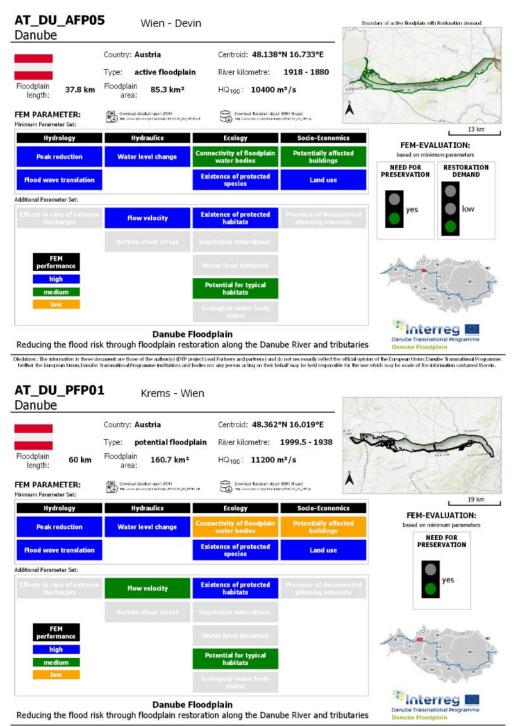


Dictainer: The information in these document are those of the author(s) (DTP projectLead Partners and partners) and do not necessarily reflect the official opinion of the European Union; Danube Transmational Programme. Neither, the European Union; Danube Transmational Programme institutions and bodies nor any newson action on their behalf may be held reasonable for the use which may be made of the information contained therein.

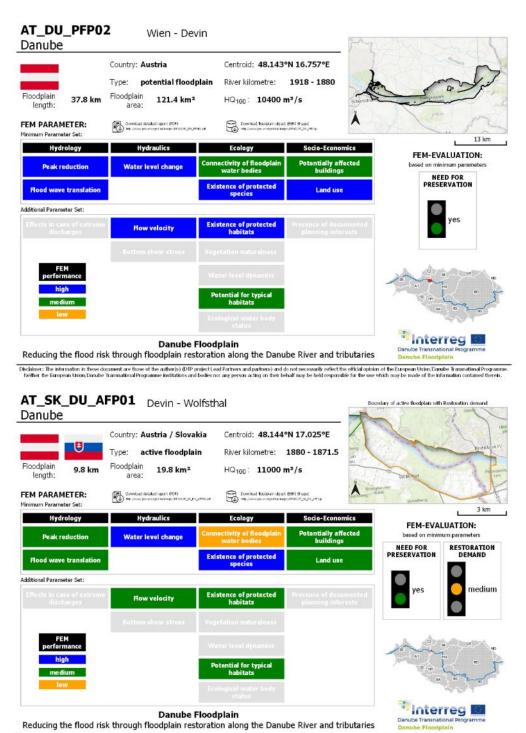




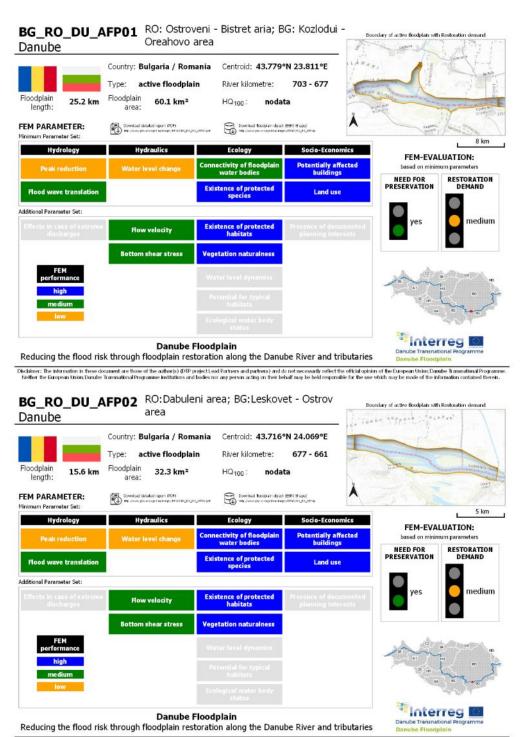




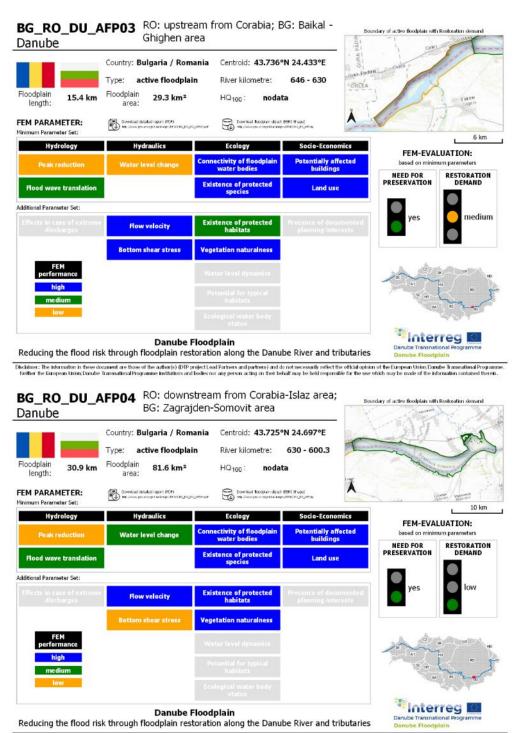




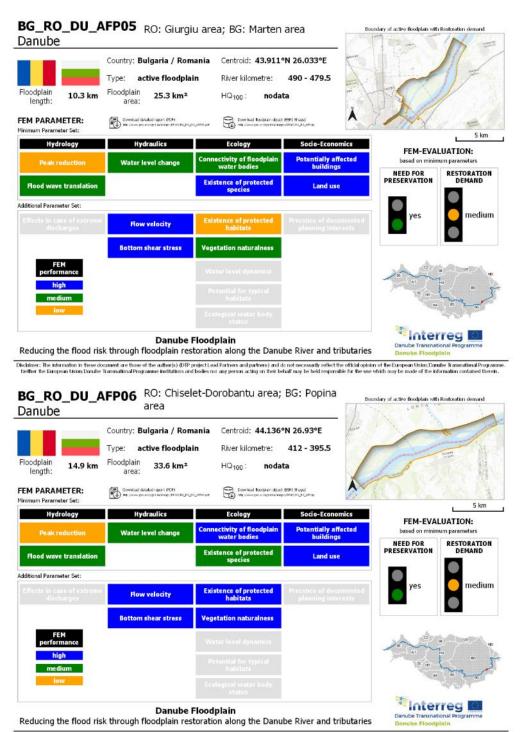




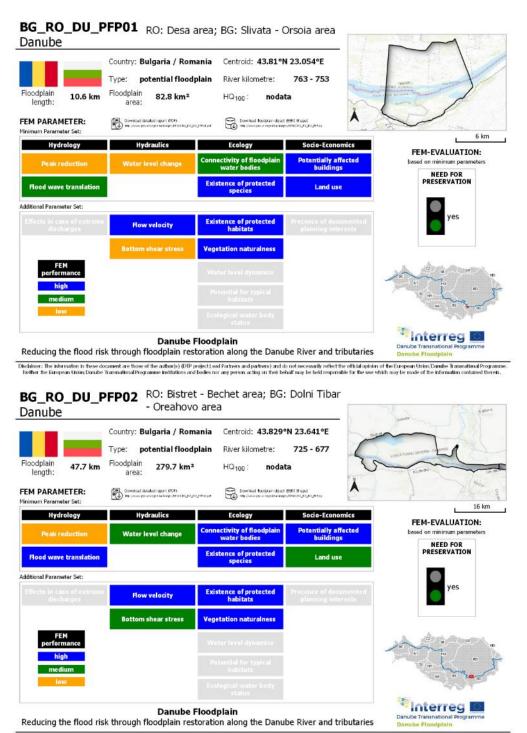




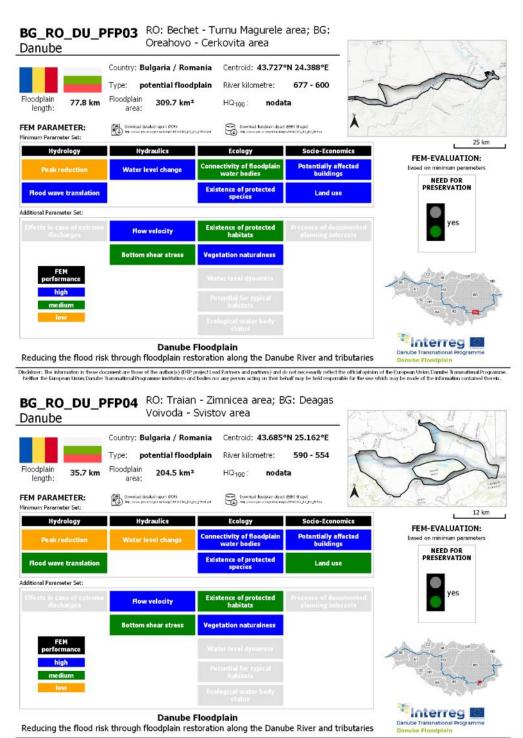




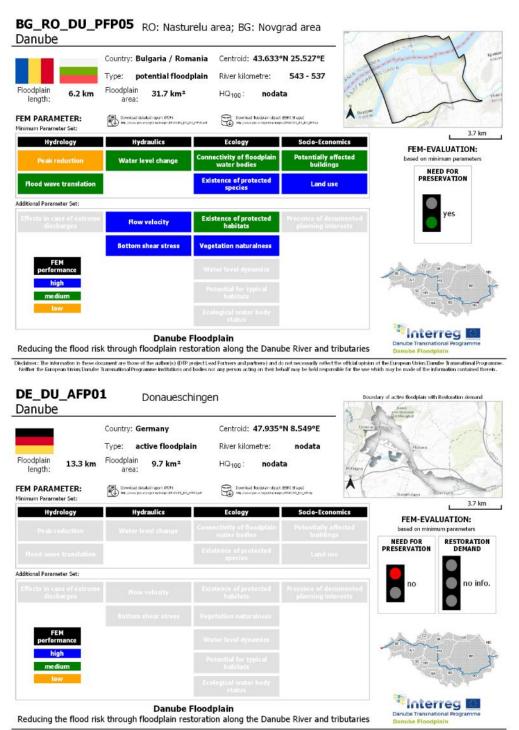









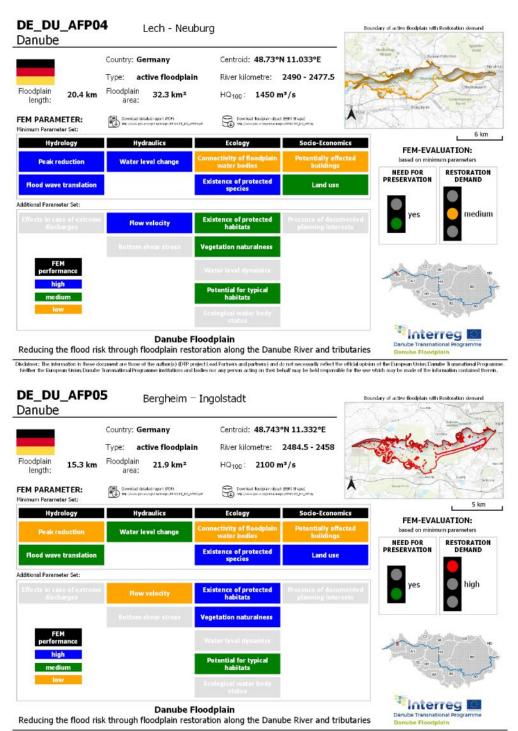




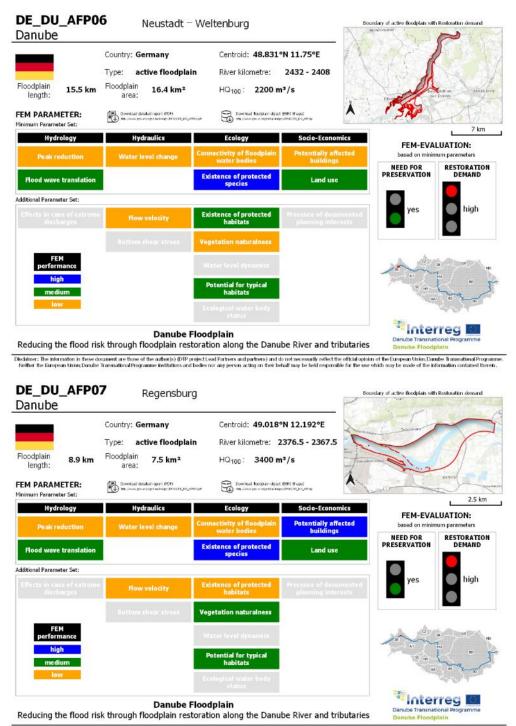




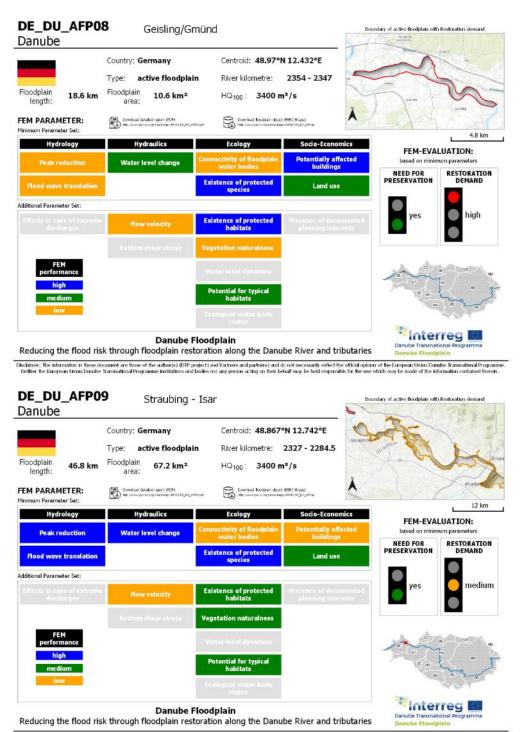




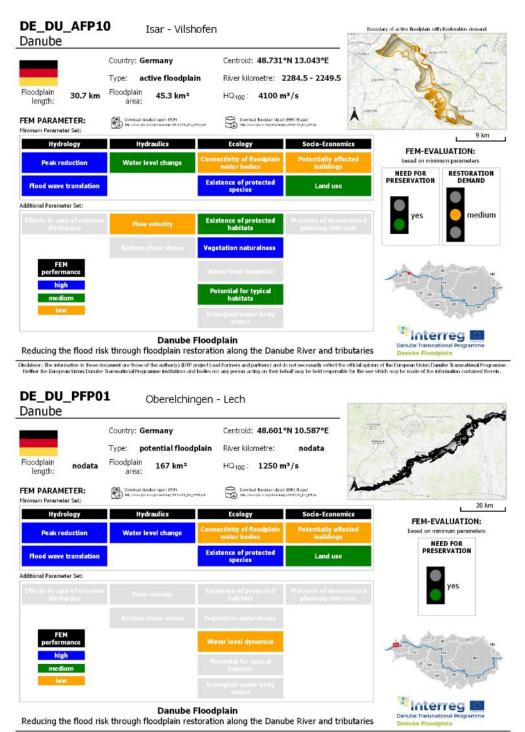










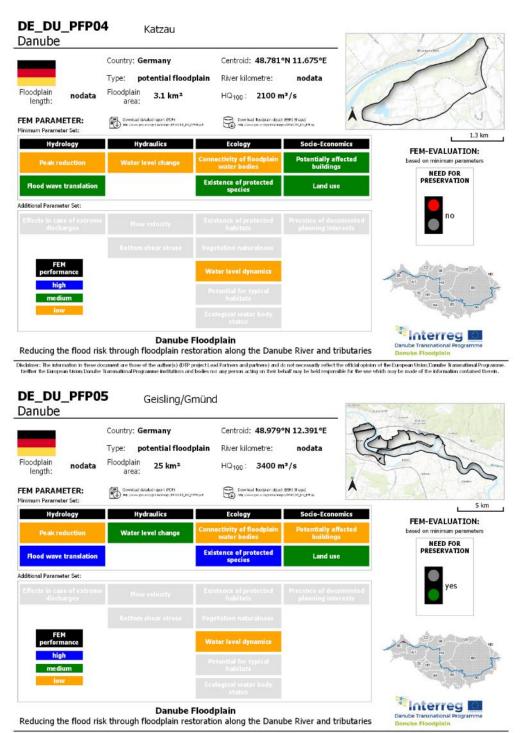




	Country: Germany	Centroid: 48.731°N 11.027°E	Headbaltage Histor
	Type: potential floodplain	River kilometre: nodata	A CO
oodplain length: nodata	Floodplain 37.4 km² area:	HQ <sub>100</sub> : 2100 m³/s	Dirturation Charling
EM PARAMETER: himum Parameter Set:	Download stated report (PCF) We (now provide the integral to image (the state_int_provide of	Download floodplain object (ESRI Shapp) NW Jowenges in teget for weeks (1992) 2012 Prove	6 km
Hydrology	Hydraulics	Ecology Socio-Econ	
Peak reduction	Water level change	nectivity of floodplain Potentially a water bodies buildin	affected based on minimum parameters
Hood wave translation	Exi	istence of protected Land u	PRESERVATION
ditional Parameter Set:			
			cumented yes
FEM	Veg	A CHARACTERINE ST	and and all more than
performance		ater level dynamics	
high medium			S m
low			M B M
leither the European Union/Danub	e Transnational Programme institutions and bodies n	aid Portners and partners) and do not necessarily reflec or any person acting on their behalf may be held respo	t the official opinion of the European Union,Danube Transnational Progr nsible for the use which may be made of the information contained ther
Veiller the European Union, Denuis DE_DU_PFP0	Tarenational Programme institutions and bodies n Großmehring	ar any person acting on their behalf may be held respo	the offilial option of the European Union Danales Transational Peop notifie for the use which may be made of the information contained ther
Neither the European Union, Denub	Tarenational Programme institutions and bodies in Großmehring Country: Germany	or any person acting on their behalf may be held respo Centroid: <b>48,746°N 11.516°E</b>	the offkial opinion of the European Union Danaba Transmittend Programities for the use which may be made of the information contained ther
teeller the European Union Darable DE_DU_PFP0 Danube	Transvational Programme institutions and bodies in       3     Großmehring       Country: Germany       Type:     potential floodplain       Elenscheine	or any person acting on their behalf may be held respo Centroid: <b>48.746°N 11.516°E</b> River kilcmetre: <b>nodata</b>	the offkid ophics of the European Union Danaba Transmitted Prog- nable for the use which may be made of the information contained there -
eenter the European Union Darable DE_DU_PFP0 Danube	Tarenational Programme institutions and bodies in Großmehring Country: Germany	or any person acting on their behalf may be held respo Centroid: <b>48,746°N 11.516°E</b>	the offs id option of the European Union Danales. It anomation drog- noide for the use which may be made of the information contained there =
DE_DU_PFP0 Danube loodplain length: nodata EM PARAMETER:	<ul> <li>Transnational Programme institutions and bodies in</li> <li>Großmehring</li> <li>Country: Germany</li> <li>Type: potential floodplain</li> <li>Floodplain</li> <li>4.9 km<sup>2</sup></li> </ul>	or any person acting on their behalf may be held respo Centroid: <b>48.746°N 11.516°E</b> River kilcmetre: <b>nodata</b>	natile for the use which may be made of the information contained ther
DE_DU_PFP0 Danube loodplain length: nodata EM PARAMETER:	Type: potential floodplain Floodplain Floodplain area: Ploodplain Floodplain Ploodp	or any person acting on their behalf may be held respo Centroid: <b>48.746°N 11.516°E</b> River kilometre: <b>nodata</b> HQ <sub>100</sub> : <b>2100 m³/s</b>	notice for the use which may be made of the information contained ther -
DE_DU_PFPO Danube loodplain length: nodata EM PARAMETER: nimum Parameter Set:	a Transmittened Programme institutions and bodies in Großmehring Country: Germany Type: potential floodplain Floodplain Floodplain area: Develout divided input (PCF) Berline and ensure of the state o	For any person acting on their behalf may be held respondent of the set	redikt for the use which may be made of the information contained ther - - - - - - - - - -
loodplain length: nodata EMPARAMETER: nimum Parameter Set: Hydrology		For any person acting on their behalf may be beld respondent to the second s	redikt for the use which may be made of the information contained ther - Use
Coordination the European Union Davable De La Du Le PEPDO Danube Floodplain length: nodata EM PARAMETER: Informer Parameter Set: Hydrology Peak reduction Rood wave translation		For any person acting on their behalf may be held respondent to the second s	redikt for the use which may be made of the information contained ther - Use
And the European Union Davable DE_DU_PFPO Danube Moodplain length: nodata EM PARAMETER: nimum Parameter Set: Hydrology Peak reduction Rood wave translation	Type: potential floodplain flood	For any person acting on their behalf may be beld respondent to the second s	Indite for the use which may be made of the information contained ther information co
Additional Parameter Set: Hernon Version Control Control Additional Parameter Set: Hydrology Historial Parameter Set: Hydrology	e Transmittend Programme institutions and bodies in P3 Großmehring Country: Germany Type: potential floodplain Floodplain 4.9 km² area: Transmittend Programme Mydraulics Mydraulics Com Excl Com Excl Com	er any person acting on their behalf may be held respondent to the second secon	Indite for the use which may be made of the information contained ther information co
Additional Parameter Set: Effects in case of extreme discolory of the set of extreme Effects in case of extreme discolory of the set of the set of extreme discolory of the set of the	e Transmittend Programme institutions and bodies in P3 Großmehring Country: Germany Type: potential floodplain Floodplain 4.9 km² area: Transmittend Programme Mydraulics Mydraulics Com Excl Com Excl Com	corrary person acting on their behalf may be held response of the set of the se	redikt for the use which may be made of the information contained ther 
Conception of the property of	e Transvational Programme institutions and bodies n P3 Großmehring Country: Germany Type: potential floodplain Floodplain A.9 km <sup>2</sup> area: A.9 km <sup>2</sup> Premoval divided raps tiltot Mydraullics Comm Nater level change Comm Excl Particular Strategy Excl Particular Strateg	er any person acting on their behalf may be held respondent to the second secon	Indite for the use which may be made of the information contained ther information co
Codplain inorderation for the construction concube con	Country: Germany Country: Germany Type: potential floodplain Floodplain 4.9 km <sup>2</sup> area: Overficit divided report (PCP) Water level change Gord Row velocity Exclose Exclose Section shear stress Water level change Kottom shear stress Vage	ter any person acting on their behalf may be bekifreepo Centroid: 48.746°N 11.516°E River kilometre: nodata HQ 100: 2100 m³/s Control Robust and und Betal Bayo) Control Robust and und Betal Bayo) Control Robust and Und Betal Bayo) Control Robust and Und Betal Bayo) Ecology Socio-Econ nectivity of floodplain Nester bedies Ecology Socio-Econ nectivity of floodplain Internee of protected species Etonoge Protected Internee of protected Inter	Indice for the use which may be made of the information contained the information contained the information
Foodplain nodata Floodplain nodata Floodplain nodata Ilength: nodata EM PARAMETER: Hydrology Peak reduction Flood wave translation dditional Parameter Set: Effects in case of extrem floeds argues	Country: Germany Country: Germany Type: potential floodplain Floodplain 4.9 km <sup>2</sup> area: Noted block of upper USP Machine por upp	ter any person acting on their behalf may be bekilreepo Centroid: 48,746°N 11,516°E River kilometre: nodata HQ 100 : 2100 m³/s Control toostan duct 690 (1900) borkal toostan duct 690 (1900) Ecology Socia-Econ borkal toostan duct 690 (1900) Ecology Socia-Econ Potentially a buildin istence of protected habitats perate of protected habitats perate of protected habitats perate of protected habitats	Induction of the information contained the i
Feither the European Union Darable	Country: Germany Country: Germany Type: potential floodplain Floodplain 4.9 km <sup>2</sup> area: Noted block of upper USP Machine por upp	er any person acting on their behalf may be bekifreepo Centroid: 48.746°N 11.516°E River kilometre: nodata HQ 100: 2100 m³/s Contact Social Action del Serio Suppl Processo acting to the series of the suppl results of floodplain social social actions of the suppl results of floodplain stences of protected species Protected Istance of protected species Protected ster level dynamics start level dynamics start level dynamics start level dynamics start level dynamics starts body status	Indice for the use which may be made of the information contained the information contained the information

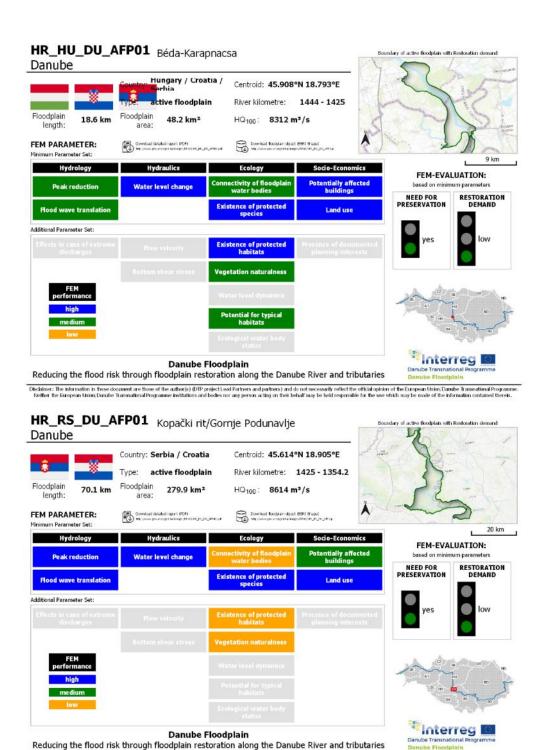
Dickliner: The Information in these document are those of the author(s) (DTP project) and Partners and partners) and do not necessarily reflect the offkild opinkn of the European Unikn, Danabe Transmational Programme. Bother the European Unikn, Danabe Transmational Hogramme institutions and bother nor any person acting on their behalf may be held responsible for the use which may be made of the Information contained therein.



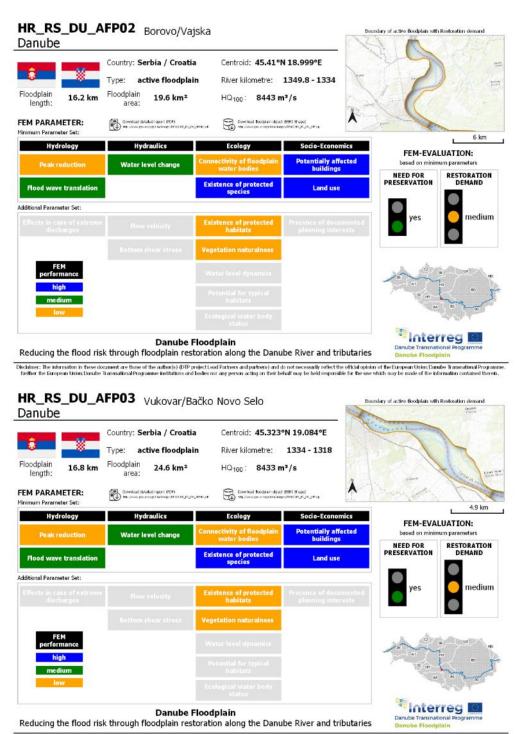


Disclaimer: The information in these document are those of the author(s) (DTP project) and partners and partners) and do not necessarily reflect the official opinion of the European Union.Danabe Transmitting Programme. Notifies the European Union.Danabe Transmittional Programme: institutions and bodies not any person acting on their behalf may be hade or the use which may be made of the information contained therein.

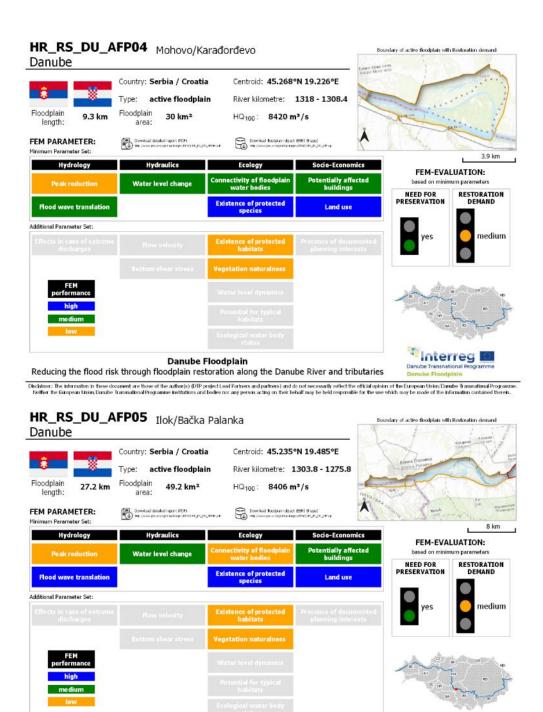












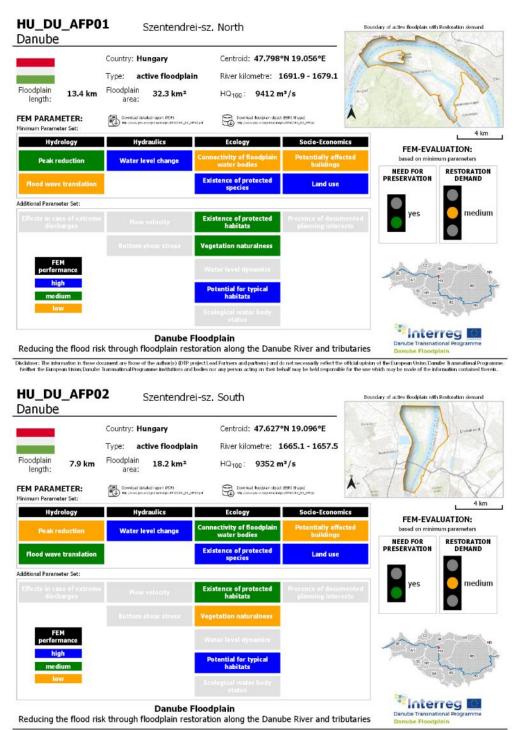
Danube Floodplain

Reducing the flood risk through floodplain restoration along the Danube River and tributaries

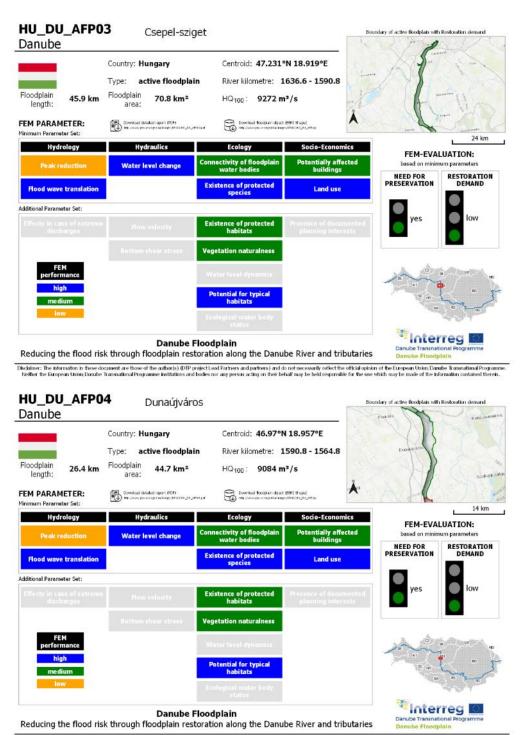
Disclaimer: The information in these document are those of the author(s) (DTP project) and partners and partners) and do not necessarily reflect the official option of the European Union; Danube Transmitting Programme.

Interreg

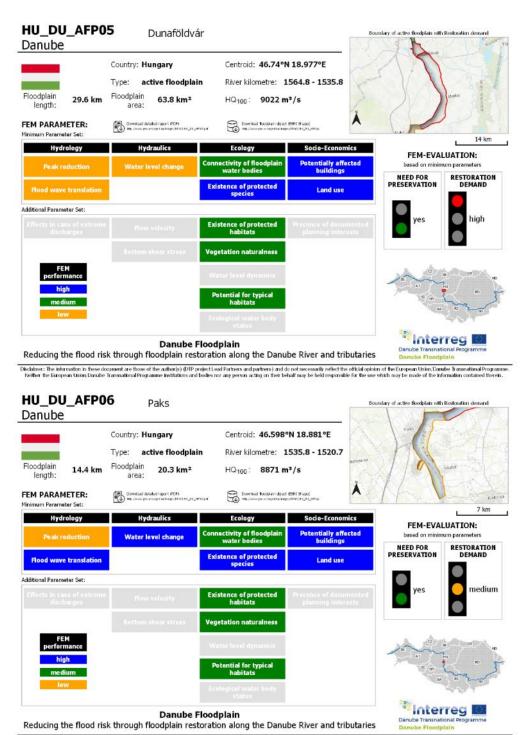




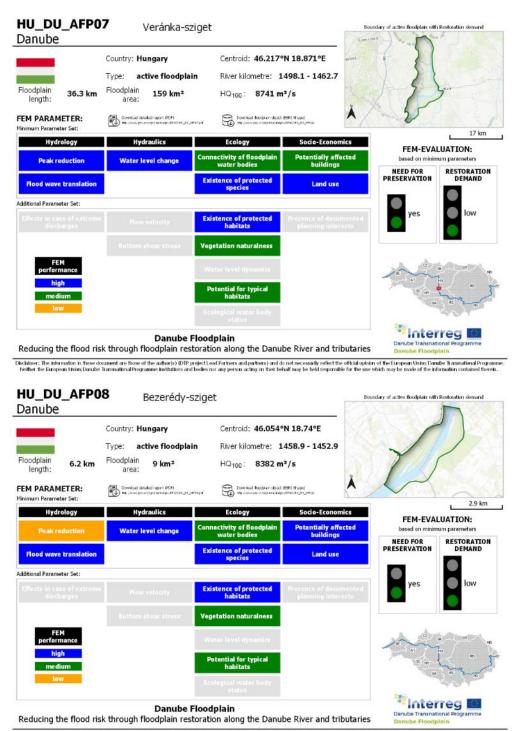




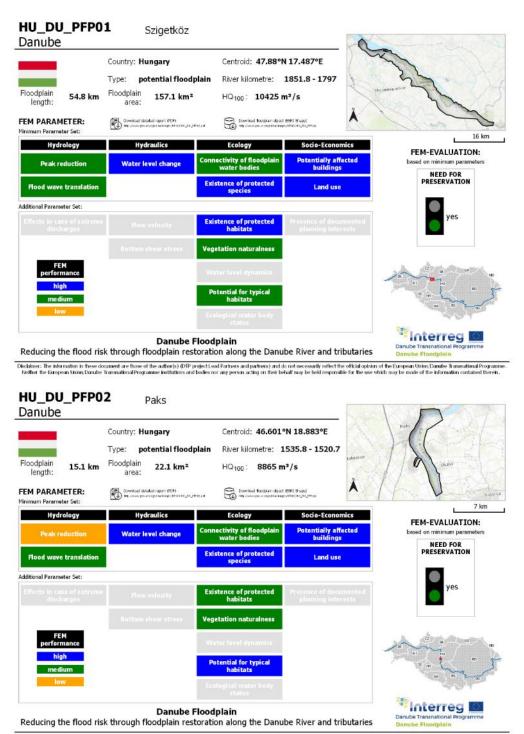




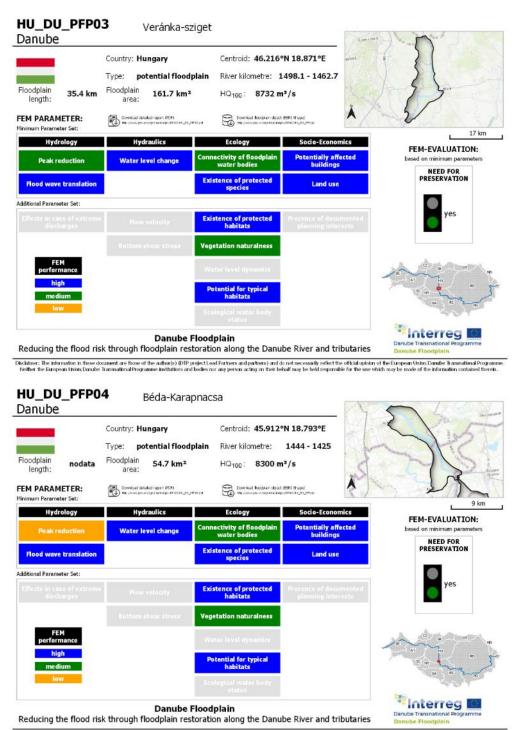




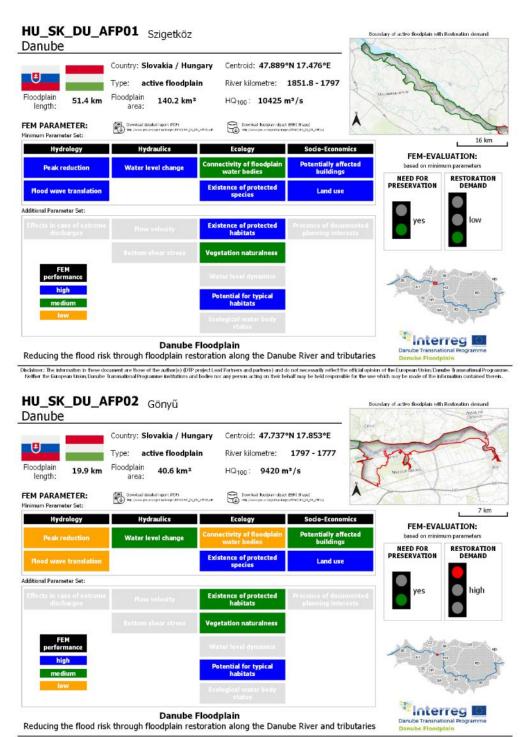




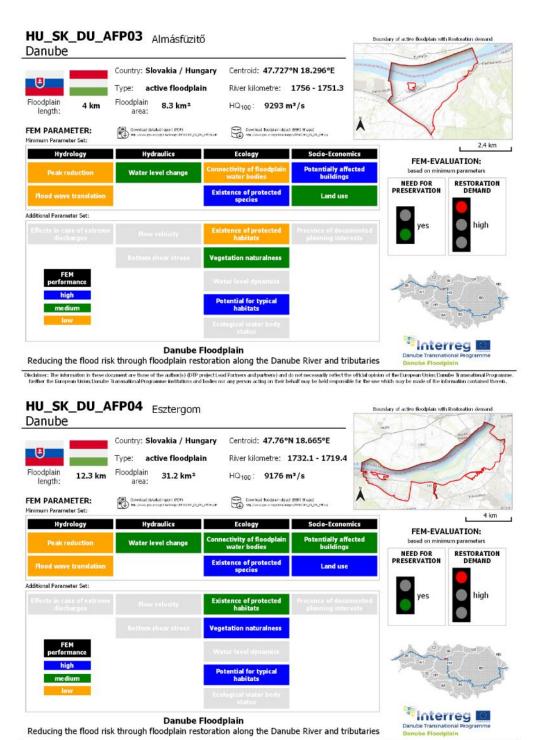




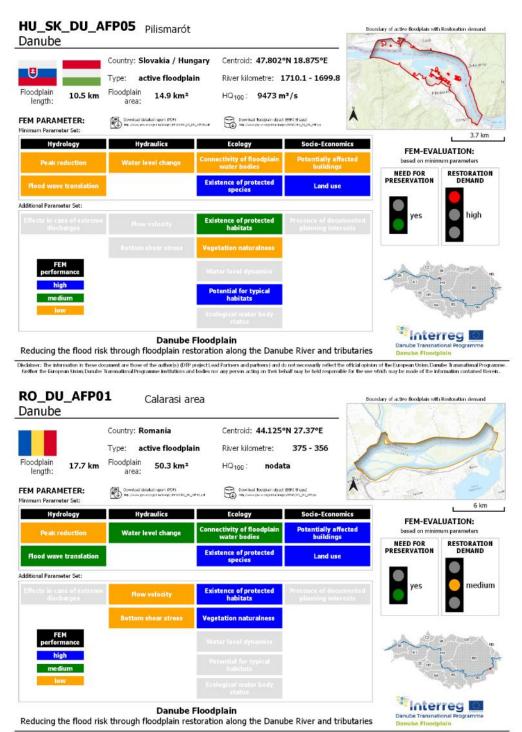




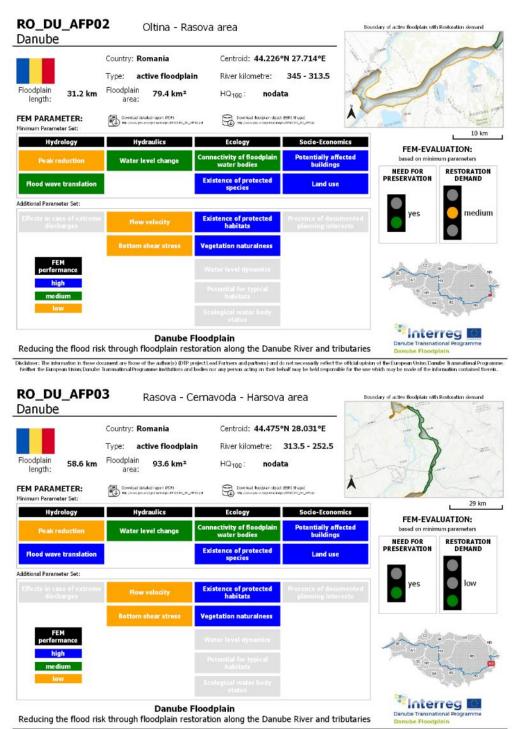




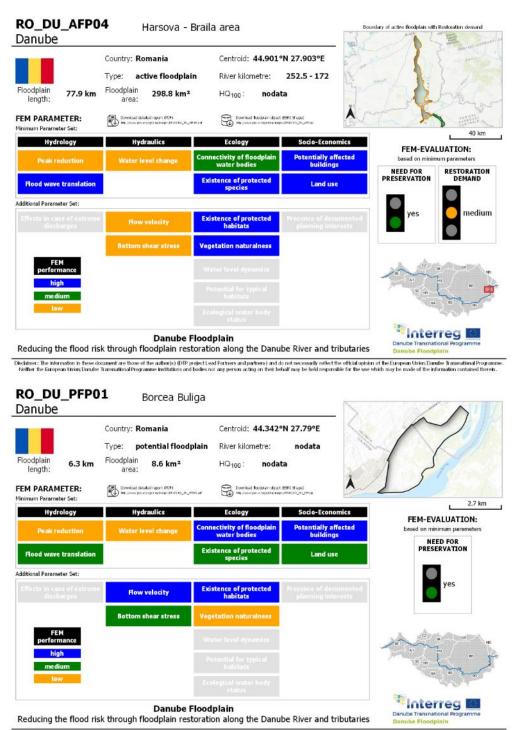




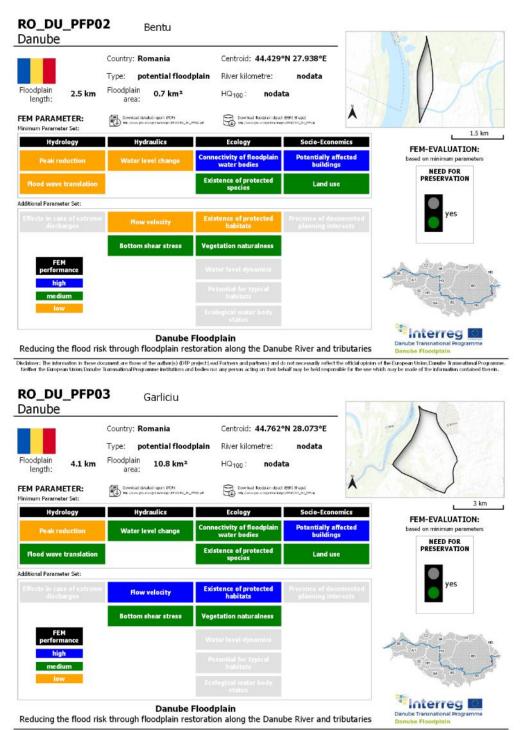




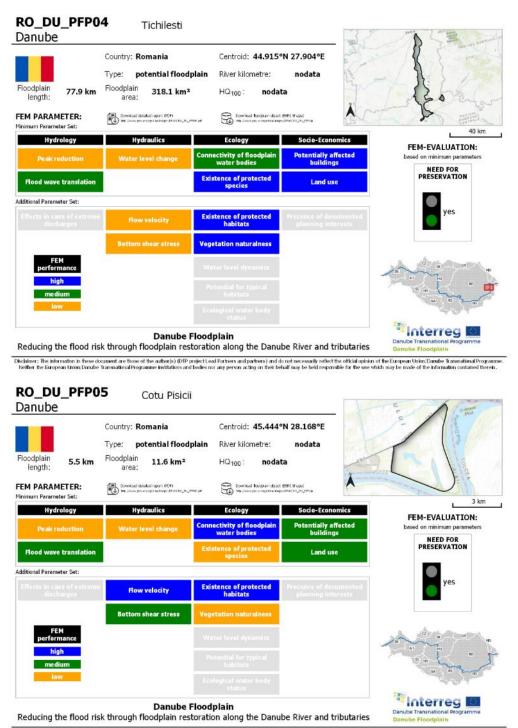










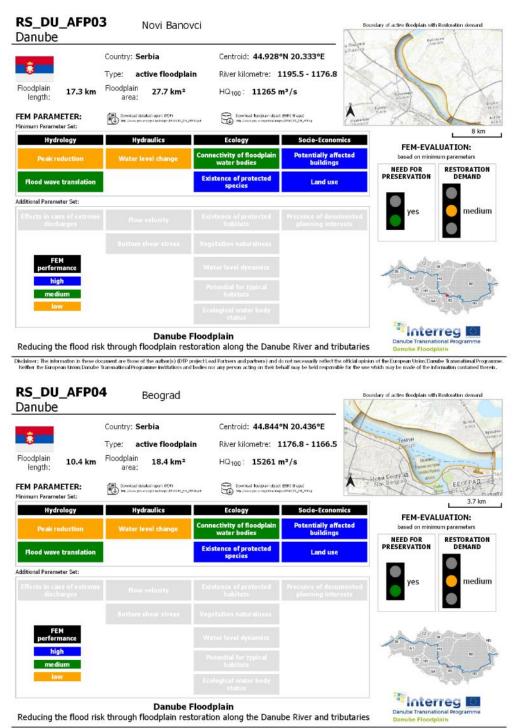




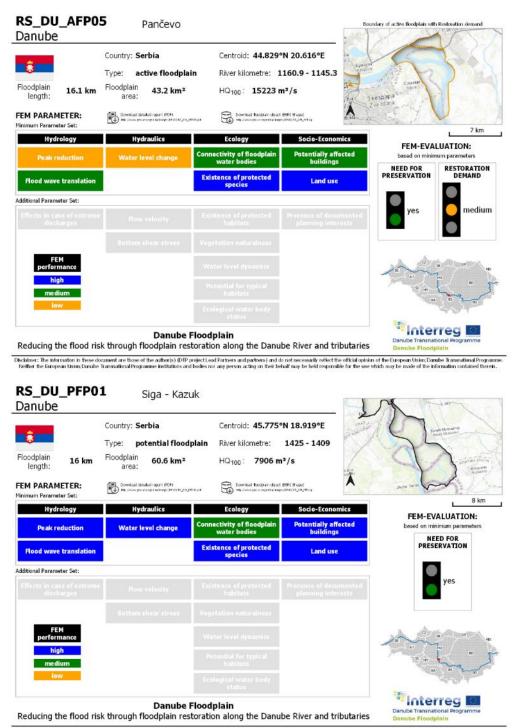
		Serbia	Centroid: 45.224	°N 19.729°E	Eere4	\$ yto! Futog	AN
ibidghin gendini the stars       16.8 km       Flooghin area;       34.8 km²       Ho no:       367 m²/s         ibidghin mer brandet stars       ibidghin area;       14.8 km²       Ho no:       367 m²/s       ibidghin area;       ibidghin	Type:	active floodplain	n River kilometre: 1	275.8 - 1258.2		v	na han and
			HQ <sub>100</sub> : 8367 m	n³/s	L	- S Brief	UE XPOBALAN
Name Result       Number Localogy       Scient Economics       Number Result         New relaxation       Water level change       Consectivity of floodplain       Number Result         Rood wave translation       Existence of graduende       Land use       Number Result         Binder Parameter Set:       Frice sin case of de atrevel dettens shear stress       Presence of de camenter being       Presence of de camenter being       Presence of de camenter being       Number Result         Binding       Row veloaity       Existence of graduende       Presence of de camenter being       Presence of de camenter being <td></td> <td>d datalod report (PCF)</td> <td>Download Roodplain abjust</td> <td>(ESRI Shapa)</td> <td>X</td> <td></td> <td></td>		d datalod report (PCF)	Download Roodplain abjust	(ESRI Shapa)	X		
Peak reduction       Water level change       Connectivity of floodplain       Peak reduction       Description       Description <thdescription< th=""> <thdescription< th=""></thdescription<></thdescription<>							6 km
Prior Nucleum       Wolds Predicating       Statistics of protected       Land use         Hood waves translation       Sciences of protected       Land use         Species       Processes of extreme discissages       Provide level of the species       Provide le		lydraulics				FEM-EVA	LUATION:
Flood wave bandlation       time species       Land use         data       time species       Land use         data       time species       Prevaneser Set:         Effects in case of existence deckarges       Row veloaty       Existence of protected hubitation       Prevaneser Set:         If performance high medium       Verar level drammice       Prevane       Prevane       Image: Set	Wate	r level change	water bodies		cted	NEED FOR	RESTORATION
Effects is case of extrement dickbarges       Provi velocity       Editations of protected habitation       Presentee of documented learning interests         FEM       Contrant sheare stress       Vagetation naturalises         Water level dynamics       Presentee of documented learning interests       Image: Contrant of the document documented in the medium boot       Image: Contrant of the documented learning interests       Image: Contrant of the documented learning interests         Maddum       Datube Floodplain Contrant of the document are how document are ho	ion			Land use		PRESERVATION	DEMAND
Bit Code of existions       How veloaity       Existing of producted       Producted of existing of exis							
FFM   Inglin   Inglin   Indition   Iware level dynamics   Night   Iware level dynamics   Partial for systed   Iware level dynamics   Iware level change   Iware level change <td></td> <td></td> <td></td> <td></td> <td></td> <td>yes</td> <td>high</td>						yes	high
performance   Nigh   medium   low   Catalogical water body Catalogical water body Status Status Status Catalogical water body Status							
Night   Invadium   low   Calegigical waters beddy classs   Danube Floodplain   educing the flood risk through floodplain restoration along the Danube River and tributaris   there the thereade a flow of the other through floodplain restoration along the Danube River and tributaris   there the thereade a flow of the other through floodplain restoration along the Danube River and tributaris   there the thereade a flow of the other through floodplain restoration along the Danube River and tributaris   there the thereade a flow of the other through floodplain restoration along the Danube River and tributaris   there the thereade through floodplain restoration along the Danube River and tributaris   there the thereade through floodplain restoration along the Danube River and tributaris   there the thereade through floodplain restoration along the Danube River and tributaris   there the thereade through River and backs nor any person acting in there bedree						an	a un ne
Collegical water bedry tatus         Datube Floodplain         Colspan= C						1	HU 80 5
Danube Floodplain         teducing the flood risk through floodplain restoration along the Danube River and tributaria         teducing the flood risk through floodplain restoration along the Danube River and tributaria         teducing the flood risk through floodplain restoration along the Danube River and tributaria         teducing the flood risk through floodplain restoration along the Danube River and tributaria         teducing the interaction in three document are flowe of the addrey (00D gradet Lead Fathers and persons acting in the behading my be held responsible for the use with may be noted of the information control         teducing the interaction along the Danube River and persons acting in their behading my behad responsible for the use with may be held responsible for the use with held responsible for the use with may be held responsible for the						DA	8 36
codplain length:       25.2 km       Floodplain area:       74.8 km²       HQ-100:       8338 m³/s         MP PARAMETER: immum Parameter Set:       Immu Develop table of tropper table of table of tropper table of	ese document are tho	n floodplain rest	oration along the Danu	lo not necessarily reflect the	official opinion o	Danube Floodp	ilain ube Transnational Progra
Length:     23.2 km     area:     Poly (0, - 0335 m²/s)       MP ARAMETER:     Demod Madd rep (1009)     Explore the Application of the Strange of	nese document are tha anabe Transnational P PO2 Country:	n floodplain rest se of the author(s) 0019 pr regramme institutions and t Koviljsko-pe Serbia	oration along the Danu ojectLead Partners and partners) and d bodies nor any person acting on their be etrovaradinski rit Centroid: <b>45.195</b>	In not necessarily reflect the shalf may be beld responsible of the state of the st	official opinion o le for the use whi Bound	Danube Floodp of the European Union/Danu kh may be made of the inf	elatin ube Transnational Progra formation contained there
Inimum Parameter Set:     Impum Parameter Set:     Impum Parameter Set:     Impum Parameter Set:       Hydrology     Hydraulics     Ecology     Socio-Economics       Peak reduction     Water level change     Connectivity of floodplain water bodies     Potentially affected buildings       Hood wave translation     Existence of protected species     Land use	ese document er etho anube Transnational P PO2 Country: Type:	n floodplain rest se of the author(s) 001P pr regramme institutions and t Koviljsko-pe Serbia active floodplain	oration along the Danu ojectLead Partners and partners) and d bodies nor any person acting on their be etrovaradinski rit Centroid: <b>45.195</b>	In not necessarily reflect the shalf may be beld responsible of the state of the st	official opinion o le for the use whi Bound	Danube Floodp of the European Union/Danu kh may be made of the inf	elatin ube Transnational Progra formation contained there
Peak reduction         Water level change         Connectivity of floodplain water bodies         Potentially affected buildings         FEM-EVALUATION           Flood wave translation         Existence of protected species         Land use         NEED FOR PRESERVATION         RESTOR	eee dooment or e this worde Transvational P PO2 Country: Type: km Floodplai	n floodplain rest se of the author(s) (DTP pro- cogramme hetHutkins and b Koviljsko-pe Serbia active floodplain <sup>17</sup> 74.8 km <sup>2</sup>	oration along the Danu ojectLead Partners and partners) and d bodies nor any person acting on their be etrrovaradinski rit Centroid: 45.195' n River kilometre: 1	io not necessarily reflect the shalf may be held responsible on 20.028°E L250.7 - 1224.8	official opinion o le for the use whi Bound	Danube Floodp of the European Union/Danu kh may be made of the inf	elatin ube Transnational Progra formation contained there
Peak reduction         Water level change         Connectivity of floodplain water bodies         Potentially affected buildings         Eased on minimum parameter buildings           Hood wave translation         Existence of protected species         Land use         NEED FOR PRESERVATION         RESTOR DEMU	eee document or et arrobe Transmittond P PO2 Country: Type: Floodplai area	n floodplain rest se of the aution(s) (DIP pro- rogramme lestitutions and the Koviljsko-pe Serbia active floodplain n 74.8 km <sup>2</sup> serbiactive floodplain	oration along the Danu operLead Partners and partners) and d boodes nor any person acting on their be etrovaradinski rit Centroid: 45.1950 n River kilometre: 1 HQ <sub>100</sub> : 8338 m	Io not necessarily reflect the shalf may be bed responsible on 20.028°E 1250.7 - 1224.8 1 <sup>3</sup> /s cent 9 voo!	official opinion o le for the use whi Bound	Danube Floodp of the European Union/Danu kh may be made of the inf	alain ube Franchisted Program formation contained there is Restantion demand
Flood wave translation         Existence of protected species         Land use         NEED FOR PRESERVATION         RESTOR DEM.	eee document are the wrote Transmittened P PO2 Country: Type: Type: km Floodplai area @ <sup>Doce</sup>	n floodplain rest se of the author(s) (DTP pro- regramme heatbulkins and b Koviljsko-pe Serbia active floodplain <sup>n</sup> 74.8 km <sup>2</sup> <sup>11</sup> at babelinger (PCP)	oration along the Danu operLead Pathers and pathers) and d badde not any person acting on their be etrovaradinski rit Centroid: 45.195' n River kilometre: 1 HQ <sub>100</sub> : 8338 m	Io not necessarily reflect the shalf may be held responsible of 20.028°E 1250.7 - 1224.8 1375 1688f Bropol Internet Strate	offkill optiken on the for the use whi Bound The use whi The use w	Danube Floodp	Idah Jaba Franchistan Program in antiboli Program Restaration contained there Restaration demand International Contained There International Containe
	eee document or eth arrobe Transmitional P PO2 Country: Type: Type: Floodplai area R Ploodplai area area	n floodplain rest se of the aution(s) (DIP pro- regramme hesthattors and t Koviljsko-pe Serbia active floodplain 1: 74.8 km <sup>2</sup> of statistic rest (RCP) interventioner (RCP) interventioner (RCP)	etrovaradinski rit Centroid: 45.1954 n River kilometre: 1 HQ <sub>100</sub> : 8338 m Ecology Connectivity of floodplain	io not necessarily reflect the shalf may be bed responsible PN 20.028°E 1250.7 - 1224.8 1375 Cetter Suppl Socio-Econom Potentially affe	official opinion of far the use with	Ensube Floodpl the European Union, Dark the may be inside of the inf ary of active floodplain with the second second second second ary of active floodplain vith ary of active flood	Alan abb Transitional Program and Transitional Program Restoration denseral
	eee document are the rande Transmitional P PO2 Country: Type: Type: Floodplai area Country: type	n floodplain rest se of the aution(s) (DIP pro- regramme hesthattors and t Koviljsko-pe Serbia active floodplain 1: 74.8 km <sup>2</sup> of statistic rest (RCP) interventioner (RCP) interventioner (RCP)	oration along the Danu operLead Portners and partners) and d boodes nor any person acting on their be etrovaradinski rit Centroid: 45.1954 n River kilometre: 1 HQ <sub>100</sub> : 8338 m representation duck the constant boots of the operation River boots of the operation Kerner of protected	o not necessarily reflect the shalf may be bed responsible on 20.028°E L250.7 - 1224.8 h <sup>3</sup> /s 	official opinion of far the use with	In the Except of the Income of	Alan abb Transitional Program and Transitional Program Restoration denseral
	eee document are the rande Transmitional P PO2 Country: Type: Type: Floodplai area Country: type	n floodplain rest se of the aution(s) (DIP pro- regramme hesthattors and t Koviljsko-pe Serbia active floodplain 1: 74.8 km <sup>2</sup> of statistic rest (RCP) interventioner (RCP) interventioner (RCP)	oration along the Danu operLead Portners and partners) and d boodes nor any person acting on their be etrovaradinski rit Centroid: 45.1954 n River kilometre: 1 HQ <sub>100</sub> : 8338 m representation duck the constant boots of the operation River boots of the operation Kerner of protected	o not necessarily reflect the shalf may be bed responsible on 20.028°E L250.7 - 1224.8 h <sup>3</sup> /s 	official opinion of far the use with	In the Except of the Income of	the information of Pog- ormation contained Prog- expansion contained Herer Restoration demond & Restoration demond & Restoration Restoration Restoration
	eee document are the same transmittend for PO2 Country: Type: Floodplai and Floodplai mean Wate	n floodplain rest se of the author(s) (DIP pro- regramme heatbaltions and b Koviljsko-pe Serbia active floodplain 1 74.8 km <sup>2</sup> 2 addated report (PCP) and active (floodplain 1 74.8 km <sup>2</sup> 2 addated report (PCP) and active (floodplain 1 74.8 km <sup>2</sup> 2 addated report (PCP) and active (floodplain 1 74.8 km <sup>2</sup> 2 addated report (PCP) 2 addated report (PCP)	oration along the Danu operLead Portners and partners) and d boodes nor any person acting on their be etrovaradinski rit Centroid: 45.1954 n River kilometre: 1 HQ <sub>100</sub> : 8338 m representation duck the constant boots of the operation River boots of the operation Kerner of protected	o not necessarily reflect the shalf may be bed responsible on 20.028°E L250.7 - 1224.8 h <sup>3</sup> /s 	official opinion of far the use with	In the Exception Union. Dark the may be inside of the inf ary of active floodplan with the exception of the information of the exception of the exception of the exception of the exception of the exception of the exception of the exception of the exception of the exception of the exception of the exception of the exception of the exception of the exception of th	the information of Pog- ormation contained Prog- expansion contained Herer Restoration demond & Restoration demond & Restoration Restoration Restoration
	eee document are the ranke Transmitional P PO2 Country: Type: Floodplai area Ploodplai area Wate	n floodplain rest se of the aution (s) (DIP pro- rogramme hestkatters and b Koviljsko-pe Serbia active floodplain n 74.8 km <sup>2</sup> standad report (CP) second change r level change ov velocity	oration along the Danu operLead Partners and partners) and d bodies nor any person acting on their be etrovaradinski rit Centroid: 45.1959 n River kilometre: 1 HQ:100 : 8338 m Ecology Connectivity of floodplain water bodies Existence of protected packing	o not necessarily reflect the shalf may be bed responsible on 20.028°E L250.7 - 1224.8 h <sup>3</sup> /s 	official opinion of far the use with	In the Exception Union. Dark the may be inside of the inf ary of active floodplan with the exception of the information of the exception of the exception of the exception of the exception of the exception of the exception of the exception of the exception of the exception of the exception of the exception of the exception of the exception of the exception of th	Alahan abe Transitioned Program aber contained therein a Restoration densend
performance Water lovel dynamics	eee document are the ranke Transmitional P PO2 Country: Type: Floodplai area Ploodplai area Wate	n floodplain rest se of the author(s) (DIP pro- regramme heatbaltions and b Koviljsko-pe Serbia active floodplain 1 74.8 km <sup>2</sup> 2 addated report (PCP) and active (floodplain 1 74.8 km <sup>2</sup> 2 addated report (PCP) and active (floodplain 1 74.8 km <sup>2</sup> 2 addated report (PCP) and active (floodplain 1 74.8 km <sup>2</sup> 2 addated report (PCP) 2 addated report (PCP)	oration along the Danu operLead Portners and partners) and d boodes nor any person acting on their be etrovaradinski rit Centroid: 45.1954 n River kilometre: 1 HQ <sub>100</sub> : 8338 m representation duck the constant boots of the operation River boots of the operation Kerner of protected	o not necessarily reflect the shalf may be bed responsible on 20.028°E L250.7 - 1224.8 h <sup>3</sup> /s 	official opinion of far the use with	In the Exception Union, Dark the may be inside of the total ary of active floodystam with the exception of t	Alahan abe Transitioned Program aber contained therein a Restoration densend
mgm Potential for typical Rem. Rem. Rem. Rem. Rem. Rem. Rem. Rem.	eee document are the ranke Transmitional P PO2 Country: Type: Floodplai area Ploodplai area Wate	n floodplain rest se of the aution (s) (DIP pro- rogramme hestkatters and b Koviljsko-pe Serbia active floodplain n 74.8 km <sup>2</sup> standad report (CP) second change r level change ov velocity	Centroid: 45.1954 Centroid: 45.1954 River kilometre: 1 HQ_100: 8338 m Ecology Connectivity of floodplain Water bodies Existence of protected pablitats Vegetation naturalness Water level dynamics	o not necessarily reflect the shalf may be bed responsible on 20.028°E L250.7 - 1224.8 h <sup>3</sup> /s 	official opinion of far the use with	In the Exception Union Dark the Hardpoon Union Dark any of active floodplan with the exception of the floodplan with the exception of the exce	Alahan abe Transitioned Program aber contained therein a Restoration densend
low Ecological water body etatus	eee document are the ranke Transmitional P PO2 Country: Type: Floodplai area Ploodplai area Wate	n floodplain rest se of the aution (s) (DIP pro- rogramme hestkatters and b Koviljsko-pe Serbia active floodplain n 74.8 km <sup>2</sup> standad report (CP) second change r level change ov velocity	Centroid: 45.1954 Centroid: 45.1954 River kilometre: 1 HQ_100: 8338 m Ceology Connectivity of floodplain Kater boligan Existence of protected highlings Vagetation naturalness	o not necessarily reflect the shalf may be bed responsible on 20.028°E L250.7 - 1224.8 h <sup>3</sup> /s 	official opinion of far the use with	In the Exception Union Dark the Histopeon Union Dark ary of active floodystam with up of active floodystam with the exception of the exception	Alahan abe Transitioned Program aber contained therein a Restoration densend
	eee document are the ranke Transmitional P PO2 Country: Type: Floodplai area Ploodplai area Wate	n floodplain rest se of the aution (s) (DIP pro- rogramme hestkatters and b Koviljsko-pe Serbia active floodplain n 74.8 km <sup>2</sup> standad report (CP) second change r level change ov velocity	Centroid: 45.195 Centroid: 45.195 River kilometre: 1 HQ100: 8338 m Ceology Connectivity of floodplain water bodies Existence of protected habitats Value lovel dynamics Patential for typical habitats	o not necessarily reflect the shalf may be bed responsible on 20.028°E L250.7 - 1224.8 h <sup>3</sup> /s 	official opinion of far the use with	In the Exception Union Dark the Histopeon Union Dark ary of active floodystam with up of active floodystam with the exception of the exception	Alahan abe Transitioned Program aber contained therein a Restoration densend

Disclaimer: The information in these obcument are those of the author(s) (DTP project) and Partners and partners) and do not necessarily reflect the official opinion of the European Union, Danabe Transnational Programme. Notifier the European Union, Danabe Transnational Programme.

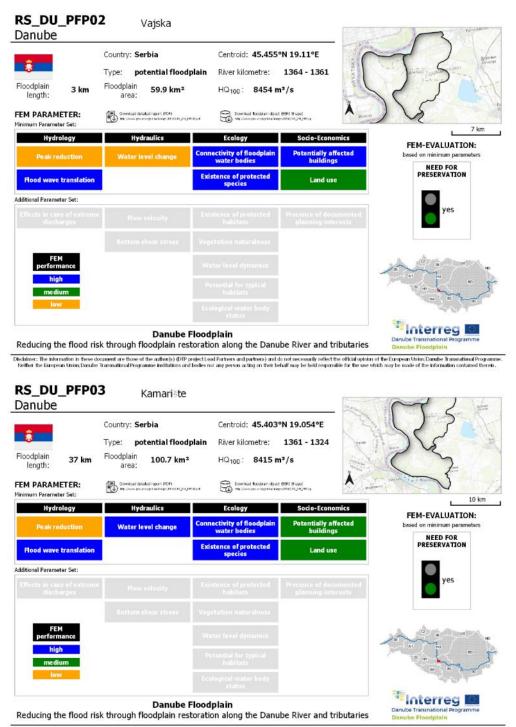












Disclaimer: The information in these document are those of the author(s) (DTP project) and partners and partners) and do not necessarily reflect the official opinion of the European Union.Danabe Transmitting Programme. Notifies the European Union.Danabe Transmittional Programme: institutions and bodies not any person acting on their behalf may be hade or the use which may be made of the information contained therein.